Title: Sustainable development in Algeria: Challenges, Strategies and Government Efforts.

Abstract

This study aimed to identify the problems of sustainable development in Algeria and the most significant measures and initiatives of the Algerian government to address the issue of triple integration, which has become mandatory in all countries and societies. To fulfill the outlined objectives of the study, descriptive and analytical methods were used to examine several action plans that concern the enhancement of the environmental state in the country, economic growth in the non-oil sector, and the improvement of the individual's living environment, which is considered crucial for sustainable development.

Finally, it can be ascertained that Algeria has implemented several development programs to manifest a sustainable environment and economic status, which would substantially augment the social condition of the country despite the hindrances observed.

Keywords: Sustainable development, Algeria, Development program, Strategy, Action plan,

1. Introduction

Over the last two decades, the concept of sustainable development has been established by public authorities, capturing the attention of the whole world since it was mentioned at the 1972 United Nations Conference on the Environment.

After years of study at the Stockholm Conference, the International Committee on Environment and Development finalized a report entitled 'Our Common Future,' which saw the need to follow alternative models, causing a qualitative leap in the concept of the relationship between development on the one hand and environmental considerations. Sustainable development expresses the desire to resolve difficulties. Its objective is to maintain a certain quality of the environment and living conditions favorable to the survival of the human species for future generations without compromising that of present generations. It is an alternative to the economist's vision of development based on a belief in the unlimited availability of resources and faith in science and technology to solve all problems.

By 2030, the world population will increase by three billion people, 95% of whom will be in developing countries. Food production will have to double, and waste and effluent production will increase in cities. Without sustainable practices, economic growth can lead to excessive degradation of natural and social resources. Therefore public authorities are challenged to reconcile the contradictory pressures on natural and social resources without sacrificing economic progress.

Algeria follows a development model based on the use of fossil fuels that are limited and highly polluting. In recent years, Algeria has suffered a financial crisis due to its dependence on a single resource, whose income has dropped. This has had serious consequences for the national economy and daily lives of citizens, thus putting the future of the country in an uncertain situation.

It should be noted that the number of people in the world's population will grow to 3 billion over the next 50 years by the year 2030, 95% of those in developing countries. The world will have to double its food production rate, and food, waste, and effluent generation will increase even further in cities, which is disturbing. However, when economic development is not accompanied by sustainable measures, living standards can be overexploited along with natural and social capital. Thus, public authorities are faced with the task of meeting the conflicting demands of natural and social staff without negating development [1].

Using the case of Algeria, research has identified that the country has adopted a development model that heavily relies on the use of fossil fuels, which are finite and

environmentally unfriendly. In the recent past, Algeria has been facing certain financial problems because the country has been exploiting only one resource and the returns derived from it have reduced. This has led to a soaring national economy, coupled with a total change in the daily lives of citizens, putting the future of the country at stake.

This research is part of a relatively long process of research and analysis; it relies on several academic journals that discuss sustainable development in Algeria, in addition to the official papers that were read. This paper is comprised of three main sections. The first part presents the precedent principles and basic concepts of sustainable development based on a scientific literature analysis. The second part of the study considers the environmental crises and sustainable development challenges faced by Algeria. Finally, we focus on an attempt by the Algerian government to achieve sustainable development.

1.1 What is sustainable development (SD)?

In 1987, the World Commission on Environment and Development adopted a definition of sustainable development that remains an international reference. Sustainable development meets the needs of the present without compromising possibilities for future generations. to meet their needs.

However, the birth of this notion is linked to an awareness of planetary limits and definiteness of natural resources. In other words, it is a long-term vision that integrates ecological and environmental dimensions as well as economic, social, and human dimensions.

The objective is to meet human needs without harming future generations by preserving natural resources, social equity, and economic equity [2].

1.2 The pillars of sustainable development

Social, economic, and environmental are the three systems of sustainable development known and acknowledged by the 1992 Rio Earth Summit. Ideally, these three (3) main pillars should be integrated. The idea is to reconcile the economic, social, and environmental dimensions to ensure sustainable viability [3]. An action could be part of sustainable development when it manages to reconcile three (3) E: economy, equity, and the environment [4,5]. In this spirit, sustainable development means achieving a balance between humanity and nature, the poor and rich, the present generation, and the future generations (fig.1).

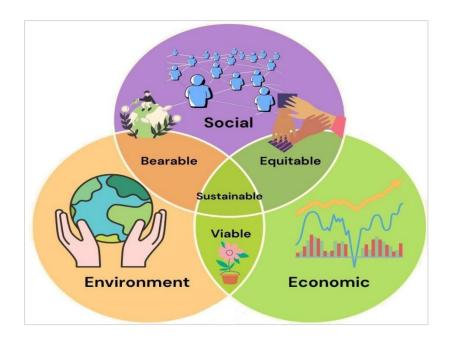


Figure.1. The three (03) pillars of sustainable development [6].

2. Environmental threats in Algeria

Algeria's geographic size is 2,381,741 km², ranking second to Sudan among African countries. Algeria is in northwestern Africa and has a Mediterranean Sea border with a 1200 km coastline. The Saharan Atlas divides the country into two distinct zones: a population of almost the entire population of the northern Mediterranean region; the remainder is in the south, including the Sahara, which occupies 85% of Libya.

The Algerian population is estimated at 44.7 million inhabitants (2020). The capital city, Algiers, has more than 2.5 million inhabitants. The climatic areas are diverse and the climate varies from Mediterranean to Saharan. Along the Mediterranean coast, there is a hot summer that is dry and has a mild and humid winter. In the north, winter is characterized by rain, whereas summer is characterized by heat. In the south, summer is characterized by rain, whereas winter is characterized by dryness, and the climate along the coast is softened by the sea. Eastern Algeria is a rainier region than the west, and its river network is strongly subject to a seasonal regime (wadis). During the rainy period, numerous salty depressions (chotts) form shallow lakes (BAD) [7].

Algeria today faces enormous environmental problems of a global nature, concerning the globe in general, the issue of the country's natural resources remains a major concern and is far from what one might expect from such an area, since they are limited and weakened by climatic conditions increasingly accelerated by anthropological actions.

2.1. Pollution caused by household waste

Waste refers to any residue from a production process, transformation, or use, any substance, any material, any product, or, more generally, any movable property abandoned, or that its holder intends to abandon [8,9]. Algerian regulations define household and similar waste as all waste, the elimination of which is handled by local authorities directly or through approved companies [10,11]. Thus, the management of household waste in Algeria is highly efficient. The quantity of waste generated annually is estimated to be 5.2 million tonnes,1.2 daily. It is of the order of 0.5 kg per inhabitant of solid waste. In large cities such as Algiers, citizens generates approximately 1.2 kg of waste per day. More than two-thirds of the urban waste generated per inhabitant per day comprises of organic elements. Fig.2 shows the percentage distribution of household waste in trashcans.

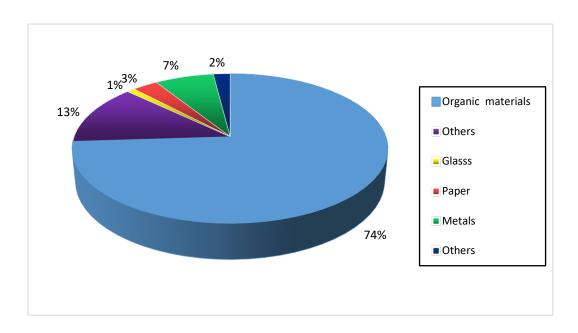


Figure. 2. The average composition of household waste [12,13].

Waste is deposited in illegal landfills that do not comply with the regulations. It is often incinerated in open air. In addition, these landfills provide a suitable biotope for the proliferation of stray animals (dogs, cats, rats, flies, and mosquitoes) that are vectors of diseases.

2.2 Industrial Pollution

Algeria's industry has experienced sustained development in terms of its diversity and capacity (Fig.3). Steel and metallurgical industries account for half of the industrial activities. However, these issues have not been addressed in industrial processes. Before the promulgation of Law 83-18 of 1983 relating to environmental protection, industrial projects were conducted without environmental impact studies. Close to

labor pools, communication routes, and amenities [14,15]. This situation is harmful to the environment and public health.

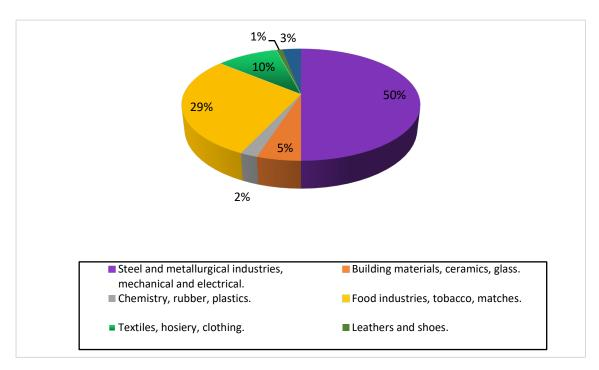


Figure.3. Waste production by major sectors of industrial activity [12,16]

In addition, industrial activities produce toxic waste that can be recovered and stored with inefficiencies. They were evaluated in 1994 at approximately 185,000 tons per year, and the same study evaluated 344,000 tons of hazardous and toxic waste, including 90% in the Wilayas of Annaba and Tlemcen. In addition, all the hazardous waste produced is often stored in makeshift dumps under deplorable conditions. A large portion of this waste is found in nature, with all the risks of soil and water resource pollution.

The Ghazaouet zinc electrolysis complex is expected to produce 40,000 tons of zinc, 90,000 tons of sulfuric acid (H₂SO⁴), and 150 tons of cadmium per year. This is the origin of the significant release of heavy metals into the environment [12,17] The analysis carried out in the region of Ghazaouet by the world organization "Greenpeace" on September 9, 1991, showed that lead, cadmium, mercury, zinc, and copper are found in more or less high concentrations, causing pollution of the soil and significant marine pollution.

2.3 Contamination of water resources

Water, an increasingly rare natural resource, is a part of the heritage of a nation in a specific way and the heritage of humanity in general. In Algeria, the issue of water resources remains a major concern because 95 % of the territory has an arid climate, aggravated by the risk of pollution, which renders the few resources available to the country unusable [16,17].

Indeed, if water management is well controlled in the coming years, the water problem will be seen from the perspective of its quality and not just its quantity [18,19]

Cases of severe surface and groundwater pollution have been recorded throughout national territory. A study conducted by ANRH showed that industrial solid waste is generally disposed of along with household waste, making a significant contribution to the pollution of mobilization works, groundwater, and soil.

2.4 Soil contamination

It may also be regarded as a decline in the quality of soil due to anthropogenic utilization of the territory[20,21]. In Algeria, the issue of soil degradation is reported, which shows that it impacts a considerable portion of the agricultural lands as well as the steppe rangelands. It includes chemical, physical, and biological degradation, such as reduction in fertility, decline in aggregate stability, and salinity. Land degradation is widely used as an indicator of sustainability, as visual evidence of environmental degradation, and diminishing biological diversity [17,20].

For a long time, soil has played an important role in major biogeochemical cycles and the fate of polluting substances. It accumulates and provides plants and animals with most elements essential to life (air, water, natural elements, nutrients, etc.). In addition to its food function, soil can also constitute an effective environmental filter by purifying the water passing through it with various pollutants that can contaminate the food chain and groundwater. This complex environment raises important questions regarding its ability to retain elements, such as heavy metals.

There was, in fact, no beneficial legal regime for soil protection, but it was considered that the earth absorbed and "digested" everything [22,23].

- *Either the critical load is exceeded or the soil no longer plays a buffering role so that pollutants penetrate the water table and rivers.
- *Pollutants accumulate in the soil to the point where a change in physical, chemical, and/or biological conditions results in their transfer.

3. Sustainable development constraints in Algeria

Algeria is currently led by a development model based essentially on limited natural wealth, ecologically very polluting, and an unfair sharing of wealth as well as the financial crisis that the entire country is facing generated by this dependence on a single resource whose income has fallen in recent years. This has had drastic consequences for the national economy and impacted the daily lives of citizens, thus putting the country's future in an uncertain situation [24]. In light of this, Algeria attempted to overcome some of these obstacles [25].

- Lack of integration in productive sectors.
- The increase in unemployment and the deterioration of income and purchasing power for families.
- ➤ The weakness of the agricultural and industrial base and the absence of a solid strategy.
- Absence of material and moral incentives in the area of budgetary expenditure.
- The problem of poverty and the increase in illiteracy.
- Lack of effective economic institutions, competition, lack of efficiency, lack of specialization in vital areas, and lack of supportive policy [26,27].
- Money supply, which corresponds to the quantity of currency circulating in the Algerian economy, reached 19,918.39 billion dinars at the end of October, compared to 17,659.64 billion dinars at the end of December 2020. This growth is mainly due to the increase in the aggregate (coins and notes in current accounts, assets immediately usable as means of payment) by 16.41%, going from 11,901.82 billion dinars at the end of December 2020 to 13,854.50 billion dinars by the end of October 2021 [28,29].
- Ferm deposits increased by 5.32%, reaching 6,063.89 billion dinars at the end of October 2021, compared to 5,757.82 billion dinars at the end of December 2020[30,31]..The evolution of demand deposits at the end of October 2021 was marked by a strong growth of approximately 23.54%, going from 4,210.00 billion dinars by the end of 2020 to 5,201.23 billion dinars.dinar by the end of October 2021. The increase in demand deposits is mainly due to the growth in demand deposits in Sonatrach [32].
- A stronger-than-expected fall in energy prices could reduce authorities' ability to support the dinar, thereby posing an upside risk to inflation forecasts.
- According to the World Bank, the Algerian multidimensional poverty rate has increased from 2.1% to 1.4% between 2013 and 2019. "Algeria's 1.4% MPR is better than its regional neighbors: Egypt (5.2%), Iraq (8.6%), Morocco (6.1%), but not Tunisia, with a comparably better low rate of 0.8%)."
- The MPI has shown that the most disadvantaged areas of the country have been cut off, even though there are some differences. The Central Highlands, the Hauts Plateaux-Ouest, and the South Region, with recent poverty rates of 4.4%, 2.6%, and 2.3%, respectively, underwent a remarkable improvement in poverty, but still remained behind the other four Algerian regions. In light of this, if we distillate the differences between urban and rural areas, we see that the poverty rate in 2019 was four times higher in rural areas than urban ones. There were no significant differences between the two survey cycles for men and women [33,34].

3.1 National context and strategy

The effects of climate change on natural and human systems are now clearly perceptible, and recurrently lead to climatic anomalies and extreme phenomena. These changes are inevitable in the scientific community.

Algeria is located in an area that is particularly vulnerable to climate change. Estimates from the Intergovernmental Panel on Climate Change (IPCC) predicted a rise in temperature of approximately 2 °C, drop in precipitation, and increase in the frequency of extreme events. While the country is already faced with a deficit in its water balance and sometimes a degradation of ecosystems, the analysis of vulnerability to climate change conducted on a national scale has highlighted the threats facing Algeria in the face of climate change. These include:

- ➤ The reduction in agricultural production is leading to a risk of food insecurity given the strong dependence of Algerian agriculture on rainfall.
- ➤ The limitation in quantity and quality of natural resources and the increase in water stress.
- ➤ The degradation of coastal areas, with a potential rise in sea levels and destruction of fishing activities.
- The resilience and adaptation capacity of forests, which have diminished and caused a major disruption of biodiversity.
- ➤ Natural hazards such as earthquakes, floods, landslide phenomena, rising groundwater from desert palm groves, wind sand, etc.
- ➤ Technological tools that threaten inhabited areas, in particular gas and hydrocarbon exploitation sites as well as energy product processing facilities [35,36].

Faced with these challenges, which compromise sustainable development, Algeria decided in line with the 2030 Agenda to adopt a strategic policy aimed at:

- The integration of climate change into policies and strategies at all levels.
- ➤ Improving education and raising awareness about adaptation to climate change and mitigation of its impacts.
- > Strengthening resilience to climatic hazards and related natural disasters.

3.2 Adaptation of town planning

To prevent natural and technological hazards, urbanization programs in line with the spirit of urban planning instruments (the master plan for development, urban planning, and land use plans) are undertaken by considering the results of periodic geotechnical and vulnerability studies.

These instruments set the fundamental orientations for the development of the territories concerned and determine the planning forecasts and rules. Specifically, they defined the conditions for development and construction to prevent natural and technological risks. Furthermore, more than three million buildings erected since 2000 have provided facade walls that are systematically made of double partitions of baked clay bricks (thermally efficient materials), and their terrace roofs are insulated with polystyrene. These measures aim to reduce energy consumption in homes to cope with climate change and limit atmospheric carbon dioxide emissions. The ministries in charge of housing and energy jointly initiated a project of 600 high-energy-performance housing units located in 11 wilayas representing all climatic zones in the country.

Other actions are being undertaken and are expected to be generalized, such as the use of materials that allow for better energy efficiency, the use of low-energy lamps in all new housing programs, the introduction of renewable energies in buildings, and the use of photovoltaics for public lighting.

3.3 Resilience to flood and forest fire risks

In 2016, the government adopted a national flood-control strategy.

It comprises of five main axes.

- ➤ Improving knowledge of the risk of flooding and strengthening awareness of these risks.
- > Reducing vulnerability.
- Review of Flood Protection Structure Planning.
- Sustainable territorial development.

The water resource sector plays an essential role in promoting institutional cooperation and coordination.

This strategy is broken down into an interministerial plan aimed mainly at ensuring the safety of people in areas exposed to flooding, particularly through the construction of flood control dams to dissipate floods, the establishment of early warning systems for floods (Sidi Bel Abbes, Skikda, and El Harrach), the development of wadis, and the protection of towns and urban agglomerations.

At the regional level, each hydrographic region has a water resource development master plan that defines strategic choices to ensure the prevention and management of risks linked to exceptional natural phenomena such as drought and floods.

Furthermore, in the field of the protection of national forest heritage, a certain number of awareness-raising actions and preventive work were carried out by the forest administration and other organizations traditionally involved in the related system before the launch of each forest protection campaign against fires.

The Forest Sector Strategy for 2035 supports actions related to the mitigation and adaptation to climate change, particularly in terms of in situ and ex situ conservation. Algeria has made efforts to safeguard and extend the network of protected areas, in particular the National Parks, increasing from 165,361 ha to 194,932 ha in 2019. These ecosystems protect forest and plant cover in a manner that contributes to carbon sequestration.

In addition, operational committees are set up at the level of each layout as well as at the level of daïras and communes. Their role is to coordinate intersectoral control operations in accordance with the forest fire plan approved by territorially competent wali. Local residents' committees have also been established to strengthen the organizational systems of local authorities [36].

3.4 Encourage energy efficiency measures

The government has decided to integrate the energy efficiency component into the management of the activities of the Sonatrach oil group, following a diagnostic program for industrial units to bring installations up to standards in terms of energy efficiency. This decision is part of a series of measures, identified by the IPCC, to combat climate change.

Furthermore, as electricity production is primarily based on natural gas, the Sonelgaz Group has contributed to GHG mitigation efforts for several decades. The development of the electricity production capacity of the group was based on the development of combined-cycle, solar, and wind power plants.

The Sonelgaz group determined actions aimed at further reducing the emissions from old power plants. These actions are in addition to the positive impacts of efforts to rejuvenate the production fleets. The conversion of diesel power plants into natural gas in localities covered by the national gasification program is also planned.

3.5 Reduce flares and greenhouse gas (GHG) emissions

The oil group Sonatrach continues to implement its program to eliminate flared gas. In addition to the government's introduction of a tax for flaring-associated gases, several actions and projects have been implemented for this purpose, such as gas compression and reinjection facilities, 32 flared-gas recovery projects, and one CO₂ sequestration project.

These actions have enabled considerable reduction in greenhouse gas (GHG) emissions. Thus, since 1973, the flaring rate decreased from 78.6% in 1970 to 8% in 2016. This reduction effort will continue and be supported through the registration and implementation of new gas recovery projects in oil installations. and gas industries to reduce the rate of gas flaring to less than 1%, as provided for in Algeria's Nationally Determined Contribution (CNDC) [36].

4. Achievements and level of achievement of the objective

A. Rehabilitate and safeguard terrestrial ecosystems and enhance their services.

In 2016, Algeria established a forest sector development strategy for 2035, which is structured around three main axes, in this case, sustainable management of forest heritage, defense, and conservation. Land restoration, conservation of floristic and faunal genetic resources with a view to their sustainable use and development, and the development and promotion of ecosystem goods and services within the framework of sustainable socioeconomic development.

In this context, a forest heritage rehabilitation program, covering 39 wilayas, was implemented. It consists of the implementation of actions intended mainly for the restoration (renovation and reconstitution) and protection of forest stands.

As part of the sustainable use of freshwater ecosystems, the fishing sector implements actions linked to

- Raising awareness of the benefits of integrating fish farming into agriculture in terms of job creation, diversification of production and income, and soil fertilization through the use of water from fish farming;
- Launch of pilot projects in aquaponics and above-ground aquaculture associated with plant production on an experimental basis

• Increasing production through the exploitation of other underground water potentials (drilling), particularly in arid and semi-arid zones, and significant potential of operating dam sites.

As part of ecosystem protection, Algeria has made sustained efforts to classify spaces as protected areas that extend over a total area of 219,332 ha. The national network of protected areas thus includes 10 national parks (Taza, Gouraya, Djurdjura, Belezma, Djebel Aissa, Tlemcen, Theniet El Had, Chréa, El Kala, BaborTababort, classified in 2019), 5 cultural parks (Tassili n'Ajjer, Ahaggar, Saharan Atlas, Touat Gourara, and Tindouf), 1 nature reserve (Cap Lindles), and 4 hunting reserves (Djelfa, Mascara, Tlemcen, and Zéralda), whose missions are the rehabilitation, multiplication, and development of native wildlife.

Internationally, eight protected areas are classified as biosphere reserves within the framework of the Man and Biosphere Program (MAB/UNESCO), covering a total area of 14,191,883 ha, and 50 wetlands are classified on the Ramsar list. International importance over an area of 2,981,421 ha and 21 Important Plant Areas in the Southern and Eastern Mediterranean: Priority Sites for Conservation (Concept of the International Union for Conservation of Nature (IUCN)) over an area of 2,611 ha (2016). Since the launch of the PNR in 2000, 809,877 ha of plantations have been planted, of which 485,225 ha are forest. These plantations account for 64% of the PNR objective, which aims to reach 1,245,900 ha by 2020. However, these plantations have enabled the reconstitution of heritage sites degraded by various factors, including repeated fires, grazing, and land clearing. Thus, it is not a question of plantations extending the wooded cover but of the densification and rehabilitation of existing woodlands. Thus, the forest area can be considered unchanged until the commitment of the new National Forest Inventory [36]

The achievements recorded by Algeria has also affected the level of safeguarding sites that are important for terrestrial biodiversity. Thus, with reference to international indicators, the proportion of sites that are important for terrestrial biodiversity and are located in protected areas increased from 24.6% in 2000 to 38.8% in 2018. The same is true for sites that are important for freshwater biodiversity, the proportion of which increased from 15% in 2000 to 49.0% in 2018.

B. Ensuring sustainable forest management

To ensure sustainable forest management, Algeria has identified and implemented the following actions.

➤ Nearly 173,000 ha of forests have benefited from development studies with a target of 1,540,000 ha by 2030, which largely include restoration aspects sustainable.

- ➤ A palliative measure was put in place in the absence of forest management studies through the adoption of simple management plans. This process resulted in the validation of five simple management plans covering an area of 7,269 ha, and eight simple management plans covering 10,619 ha are being validated.
- ➤ Capacity building for forest administration field managers in the development of simple management plans in a 'training through action' mode.

However, establishing a consensus indicator for sustainable forest management is difficult. The United Nations recommends the use of four sub-indicators, each of which refers to a particular dimension of National Forestry Strategy.

The international database reveals a non-decrease in these sub-indicators over the last decade, which would be a sign of forest management with a view toward sustainable development, although progress is slow and sometimes insignificant. It should be noted, however, that these indicators seem insufficient because they do not take into account, in particular, forest fires, which affect the increase in the area of forests. However, since 2000, Algeria has recorded 491,000 ha of land covered by fires. Furthermore, these indicators do not consider the obsolescence of forest management.

C. Combat land degradation and desertification

A vast treatment program for 107 watersheds upstream of hydraulic structures is underway as a part of a policy to combat water erosion and soil conservation. This intervention plans to cover a territory of nearly 5.6 million hectares across 30 wilayas and 747 municipalities. Currently, 66 watersheds are being treated by essentially carrying out a volume of 1,300,000 m³ of soil defense and restoration work (torrential correction, fixing of banks, stone lines, and low walls) and planting 89,000 ha, with a rate of progress of 84% in 2018.

Another result to be achieved is the reduction of desertification and restoration of soils and degraded lands in pastoral regions. To this end, the action plan was implemented and concerned 30 Wilayas and 723 municipalities, which has enabled the following achievements:

• Development and protection of ecosystems: Nearly 31,900 ha of forest plants and 22,800 ha of fruit plants have been planted to maintain wooded spaces. Protection of economic infrastructure and agricultural land against silting. Therefore, 4,100 ha of threatened dunes were fixed at the level of the green dam area. Likewise, more than 2,600 ha has been developed, supplemented by water and soil conservation work by carrying out approximately 1.2 million m3 of torrential correction, as well as 1,200 ha of bank fixation.

- Pastoral development: To improve fodder potential and regenerate natural resources, intervention in alfa layers and rangelands combined pastoral plantations on nearly 14,900 ha and fencing on 72,000 ha.
- Improving the living conditions of populations: More than 7,300 km of rural access roads have been built and 5,000 renewable energy kits have been developed with the aim of reducing pressure on natural resources as a source of energy. (Firewood in particular)
- Treatment (fixing) of the dune cordon of the Green Dam: Between 2016 and 2017, 87 ha was treated for a target of 56,000 ha at the level of the Green Dam area, that is, a progress rate of 3% [36].

D. Preserving and enhancing biodiversity and protecting areas essential for biodiversity

An important aspect of the forest sector's strategy is the creation of new protected areas. The establishment of protected areas is an important mechanism for safeguarding certain remarkable sites, including mountains and mountain ecosystems. stems from a decline in biodiversity. The objective of 2030 is to have 13 sites between national parks and nature reserves for a total area of 1,283,480 ha, including five new sites to be classified as protected areas containing floristic and faunal genetic resources in view of their rational use and development.

In addition to the eight national parks with areas of 165,361 ha, an effort to classify two new sites was recorded in January 2019 (Babor-Tababort National Park and Cap Lindles), bringing the total PA surface area to 194,932 ha. It should also be noted that four protected areas (Mazafran, Réghaia, Zemmouri, and the Chenoua protected area) were classified in accordance with Law No. 02-02 of February 5, 2002, relating to the protection and development of the coastline.

There is a direct correlation between the vegetation cover of mountains and their capacity to fully play a role in the ecosystem. Therefore, the vegetation cover index of mountainous areas can provide an adequate measure of the conservation status of mountain ecosystems.

Both climate change and deforestation can increase habitat vulnerability to shelter biodiversity. The overexploitation of the seas further accentuates this risk. Assessment of the state of biodiversity in the country using the Red List index necessitates a checklist of flora and fauna where the state is of concern.

endangerment status based on the classification made by the IUCN (International Union for Conservation of Nature). Information on the availability and quantity of wild fauna and flora is scarce, given the lack of a national census, which is an important step for updating the data and introducing relevant conservation measures [36].

Concerning access and benefit sharing (APA), in an intersectoral approach, the forest administration conducted a project in 2016 concerning 'The establishment of a national, legal, and institutional framework on access and use of genetic resources as well as the fair and equitable sharing of benefits arising from the use and knowledge of genetic resources in compliance with the Convention of Biological Diversity (CBD) and the Nagoya Protocol in Algeria.

Another aspect of wildlife protection is anti-poaching and the fight against illicit trade in live animals through, among others, enforcement of the Convention on International Trade in Endangered Species of Fauna and Flora (CITES), which Algeria ratified in 1982.

In addition, within the context of the program of Integrated Monitoring and Assessment of the Mediterranean Sea and its coastal zone launched by the Barcelona Convention for the protection

In the Mediterranean region, there is a national monitoring program for non-indigenous marine species (ENI) in Algeria. This program led to the production of a list of non-native marine organisms and a plan to monitor them.

E. Sustainable development and energy issues

It is now imperative both for oil producing countries and for oil consumers, as well as for global companies, to turn to alternative energy sources, with the conviction that fossil fuels, and more especially oil, are exhaustible energies on the one hand, and that it is the main factor in the increase in greenhouse gas emissions, and more particularly carbon dioxide, which further accentuates global warming, which induces sudden climatic disturbances that harm humanity [37].

Today, with the substantial growth in internal energy consumption (+14%/year for electricity and 7%/year for natural gas), this energy model, which is based on an energy mix of 98% fossil fuels (30% oil and 68% gas), cannot be sustainable, and risks become completely irreducible in the near future if we do not react [38].

To resolve this problem, the government launched the National Renewable Energy and Energy Efficiency Program in 2011, elevated to the rank of national priority in 2016, but has not been followed by any tangible progress on the ground. A total capacity of 343 MW is provided by approximately 20 photovoltaic solar power plants built between 2014 and 2017 in the South and Hauts-Plateaux [39].

According to an activity report carried out by the Renewable Energy Commission, the installed capacity of this type of energy in Algeria since 2010 has been approximately 400 MW.

"The achievements of installed capacities in renewable energies between 2010 and 2019 are estimated at 390, or 1.8% of the 22,000 MW of the total capacity to be deployed by 2030.

A simple comparison between the installed capacities for the production of electricity from gas and those based on renewable resources over the last decade highlights, that between 2010 and 2019, "those installed mainly in the form of gas turbines practically doubled, going from almost 11,000 MW in 2011 to almost 21,000 MW in 2019, which shows that "those all the priority has been granted to the development of electricity production from natural gas during the last decade", contrary to the ambitious discourse on the preponderant place to be given to renewable energy [40].

F. Sustainable development and water management

Algeria is among the countries classified in the category of countries poor in water resources, with a water endowment of 600 m³ per inhabitant per year. This is explained by the extent of the Algerian territory, covering 2,381,741 km², the majority of which (87%) are deserts where precipitation is almost zero. Ninety% of the surface water is located in the Tell region, which covers approximately 4% of the territory and is home to 65% of the country's population, estimated at 40 million inhabitants in 2016 [40].

Algeria is subject to unfavorable physical and hydroclimatic conditions owing to its geographical location in arid and semi-arid zones. For several decades, she has suffered from climatic hazards, including chronic droughts, shortages, and devastating floods, in addition to demographic and economic growth, with an increasing need for drinking, industrial, and agricultural water. The contribution of runoff to the surface water systematically decreased. Flows that are too low have the impact of insufficient filling of the existing dams [41].

To address this situation, the state has adopted a water sector development strategy for 2030 with the following main objectives:

- > Satisfy, quantitatively and qualitatively, the water demand of the entire Algerian population
- ➤ Ensure the availability of water for productive activities

> Preserve the living environment of citizens, water resources, and the environment

This strategy is structured around the National Water Plan (PNE), Regional Water Resources Development Master Plans (PDARE), and National Sanitation Development Plan (SNDA). These strategic planning instruments set objectives and programs in terms of water access for different uses, sanitation, and resource preservation.

The principle of sustainable development is enshrined in the main legal texts and instructions concerning land use planning, environmental protection, and the management and mobilization of water resources.

The new Algerian Constitution of 2016 devotes through Article 19 the rational use of natural resources as well as their preservation for the benefit of future generations (Law No. 05-12 of August 4, 2005, relating to water completely reviews Algerian legislation in this area, with a view to implementing strategic management tools for the integrated management of water resources within the framework of sustainable development) [42].

During the period 2000-2016 to a budgetary envelope of more than 50 billion USD for the implementation of a very ambitious development program, which was translated by the improvement in national indicators in terms of water resources.

Algeria has been set to mobilize water resources through the implementation of:

- ➤ 80 dams with a storage capacity of more than 8.3 billion m3, to which must be added five (05) dams currently under construction with an additional capacity of 300 million m³.
- \geq 2,800 boreholes managed by Algérien Des Eaux (ADE) to strengthen and secure the drinking water supply, particularly for secondary towns and scattered areas, with a production capacity of more than 3,200,000 m³/j.
- ➤ Eleven (11) large seawater desalination units, managed by dedicated project companies, with a drinking water production capacity of 2.1 million m³/day, and four (04) units in the production stage project: two of 300,000 m³/d each, one of 70,000 m³/d and another 50,000 m³/d.

- > 27 demineralization stations, in order to guarantee that available and quality drinking water meets current standards, particularly for the benefit of the populations of the localities of the wilayas in the south of the country.
- ➤ 21 major transfer and supply systems between the geographical areas of the country, to consolidate the principles of equity and universality of access to water; thanks to a total length exceeding 4000 km and a daily capacity of 2.9 million m³ intended for the drinking water supply of 15 million inhabitants.
- ➤ 127,000 km of the length of its drinking water supply and distribution network, whereas it did not exceed 55,000 km in 2001, making it possible to densify the network of the national drinking water network and reach homes located particularly in scattered areas and/or far from urban centers.
- ➤ 14,365 reservoirs and water towers make it possible to mobilize 9 million m³, thus ensuring regular availability of drinking water to populations.

G. Sustainable development and urbanization

Algeria has been through the process of adopting urbanization at an accelerated rate in the last two decades. The results from the general population and housing censuses in 1998 and 2008 represent Chantiers, which urbanized 58.3%, then 65.7%, an urbanization rate that has been estimated to be around 70%, including 751 urban settlements in which there is a constellation of urban areas. Of these, 279 are cities with at least 20,000 inhabitants.

This rapid and continuous expansion poses significant challenges. It contributes to infrastructure congestion, housing and transport tensions, increased fuel consumption, and atmospheric pollution. Thus, the evolution of the number of households and the rate of urbanization by 2030 will generate annual housing needs of between 230,000 and 260,000 housing units, without counting the necessary operations to renew existing assets, particularly those built before 1962.

The consequences of this urbanization can be even more damaging given that several regions of Algeria with a high urban concentration are vulnerable and particularly exposed to major risks (earthquakes, floods, landslides, etc.). Finally, climate change, whether driven by natural or anthropogenic factors, accelerates people's and cities' exposure to natural disasters.

The government is fully aware of the problems faced by the people and has committed to the implementation of an urbanization programme aimed at improving urban living spaces and cities. The goals of this study are as follows:

- Increased availability of high-quality housing at a lower price and improved basic services, especially transportation services in urban places.
- A national urban policy that promotes a quality living environment for citizens.
- Organized and controlled urbanization, including rebalancing at the national level of the urban framework.
- Strengthening the resilience of urban spaces to natural disaster risks.
- Reduce the negative environmental impacts of cities.

The government's efforts are also aimed at raising awareness and supporting industrial companies in respecting the national legislative and regulatory framework relating to environmental protection and the abandonment of manufacturing processes that are polluting or dangerous for health and safety. environments [36].

Conclusion

It would be necessary to write a long book to deal with the subject as complex and fascinating as the Algerian approach to sustainable development. Many things have not been covered in this article, but the essentials will have been mentioned in the sense that it has been highlighted that sustainable development in Algeria has not yet set a precedent, but that sustainable development believes it is possible, provided a certain amount of knowledge, from which we note that Algeria faces several constraints and challenges, such as environmental pollution, economic growth rate, inflation, unemployment, and poverty. In the presence of inappropriate incentives, the pressures exerted on natural heritage by economic activities risk compromising its capacity for regeneration, thus causing irreversible effects.

Algeria has adopted a sustainable development strategy centered on the integration of the principle of environmental sustainability into various economic and social development programmes by improving sustainable growth and reducing poverty at the lowest levels.

However, Algeria continues to achieve its desired sustainable development objective. The state must strengthen its efforts and strategies and raise public awareness about the need to apply the notion of sustainable development through simple daily gestures. Until now, this subject has not been and is not yet one of the major concerns of Algerians in the face of current hot issues such as food security, unemployment, and housing problems.

Finally, in terms of approaches, there are multiple, depending on the area studied, which leads some authors to say that sustainable development is an approach that recommends thinking globally and acting locally.

References

- [1] Farinet Jean-Luc, Niang Seydou. 2004. Recycling waste and effluent in urban agriculture. In: Sustainable development of urban agriculture in French-speaking Africa: issues, concepts and methods. Smith Olanrewaju B. (ed.), Moustier Paule (ed.), Mougeot Luc J.A. (ed.), Fall Abdou (ed.). Montpellier: CIRAD, 143-172.ISBN 2-87614-551-0
- [2] Djennadi L., 2021. Purposes, content and educational approaches of engineering schools in Algeria facing environmental challenges. Doctoral thesis. The National School of Management and the National Conservatory of Arts and Crafts: 326,400 p.

- [3] Godard O., 2015. Environment and sustainable development. A metaeconomic approach (De Boeck).
- [4] Brunel S., 2018. Sustainable development (Presses Universitaires de France).
- [5] Mulder K. Francoeur É., 2009. University of Quebec, & School of Higher Technology. The engineer and sustainable development. Presses de l'Université du Québec; University of Quebec, School of Higher Technology.). Development Brunel, S. (2018). Sustainable development (Presses Universitaires de France).
- [6] MAALOUL F., 2019. Sustainable Development Between Myth and Reality. France.https://www.clim-pac.fr/le-developpement-durable-entre-mythe-et realite/#les-3-pillars-du-developpement-durable, accessed February 15, 2023.
- [7] Attalah and Bouchama., 2018. Algeria towards Sustainable Agricultural Development. Bulletin of the Egyptian Geographical Society. 91(1): 49-66p.
- [8] La Savoie vivant., 2019. Our top 10 tips for sustainable development. https://savoievivante-cpie.org/conseils-pour-le-developpement-durable/,accessed February 16, 2023.
- [9] BDC (THE BUSINESS DEVELOPMENT BANK of Canada)., 2023. Globalization.Canada.https://www.bdc.ca/fr/articles-tools/boxtoolsentrepreneur/gabarits-documents-guides-affaires/glossary/globalization,Accessed February 28, 2023.
- [10] GUEYE N., 2010. Sustainable development and globalization the role of the Francophonie. Doctoral thesis. Jean Moulin University Lyon 3: 529 p.
- [11] MARTINEZ C., 1998. The Social and Economic Impact of Globalization: international reactions. https://press.un.org/fr/1998/19980918.ag789.html, accessed February 25, 2023.
- [12] Medjitna., 2021. Nature and extent of the environmental issue in Algeria: a country at major risks. qabas journal of human and social studies. 05(02): 1039-1052p.
- [13] Coastal Development Program (PAC) "Algiers coastal zone". Fight against pollution linked to solid waste, Ministry of Territorial Planning and the Environment (MATE), (2004) p64
- [14] L. Benadda. Study of pollution in the Oued Mouillah watershed (Haute Tafna). Magister's memory. Hydraulics Department. University of Tlemcen, (2004) p67.
- [15] E. Emmanuel. Assessment of health and ecotoxicological risks linked to hospital effluents, Doctoral thesis in Waste Sciences and Techniques. National Institute of Applied Sciences of Lyon, (2004) p302

- [16]B. Mouhouche. Water and its impact on biodiversity. National action plan and strategy on biodiversity, project ALG/97/G31. Volumes VI, (2002).
- [17]Ministry of Land Planning and Environment (MATE). State of the environment and policies followed. Alger. Algeria, (2003) p175-236.
- [18]Y. Kehila et al. Methodological approach for the implementation of design, monitoring and control tools for urban solid waste treatment and elimination facilities in Developing Countries (DCs): role of interuniversity research. Mostaganem. Algeria (2006).
- [19] A. Abdelaguerfi. Action plan and national strategy on biodiversity. Assessment of needs in terms of capacity building necessary for the assessment and reduction of risks threatening the elements of biological biodiversity in Algeria. Volume V, (2003).
- [20] B. Guouas. Land degradation and biodiversity in Algeria. National action plan and strategy on biodiversity, project ALG/97/G31. Volumes VI, (2002).
- [21] UNEP/MAP/CP RAC. State of the art of sustainable production in the Mediterranean. MAP Technical Reports Series No. 165 UNEP/MAP, Athens, (2006) p25-38.
- [22] P. Guassart. Contribution to the study of interactions of soil organic matter with heavy metals. Structural and analytical studies of model molecules. Doctoral thesis in instrumentation and advanced analyses. University of Science and Technology of Lille. France, (2001) p245.
- [23] O. Catherine. Waste "legal definitions and consequences", 2nd Edition (1997). AFNOR. France, p45-57.
- [24] National Economic and Social Council (CNES). Report on the environment in Algeria, (2000).
- [25] C.I. Faurie, C. Ferra, M. Paul, J. Deraux and j.L. Hemptinne. Ecology "Scientific and practical approach", 5th Edition: TEC and DOC (2003). Paris, p432-439.
- [26] F. Ramade. Encyclopedic dictionary of pollution, Edition: science international. (2000). Paris, p834.
- [27] Mr. kehila et al. Waste storage centers (landfills) and the use of geosynthetic materials as a sealing barrier for environmental protection. Algiers, (2001) p45
- [28] Ministry of Territorial Planning and the Environment (MATE). National register of special waste "ecological disposal" of special waste. Algiers (2002).

- [29] Benali A., 2017. Sustainable development in Algeria: a real and relevant strategy to succeed in the economic transition.
- Algeria.https://www.algerieeco.com/2017/05/30/developpement-durable-en-algerie/, accessed May 10, 2023.
- [30] Khababa A, Bougher R., 2009, economic facts, economic globalization and sustainable development. University Youth Center, Alexandria: 370 p.
- [31] MESBAHI F., 2021. Evolution of the concept of sustainable development in Algeria: "strategy and perspectives". Modern Economic and Sustainable Development. 40 (01): 25-39 p.
- [32] Algeria Eco., 2021. Money supply, credits to the economy, economic growth: the figures of the Governor of the Bank of Algeria.
- Algeria.https://www.dzairdaily.com/taux-de-chomage-officiel-algerien-algerie/, consulted on 13 May 2023.
- [33] NASSIM B., 2019. Algeria: Here is the official unemployment rate in Algeria. Algeria.https://www.dzairdaily.com/taux-de-chomage-officiel-algerien-algerie/, consulted on May 12, 2023.
- [34] The World Bank., 2021. Poverty in Algeria: What the World Bank report says. Algeria. https://www.algerie-eco.com/2021/12/28/pauvrete-en-algerie-ceque-dit-le-rapport-de-la-banque-mondiale/, accessed May 12, 2023.
- [35] MESIKH A., 2014. Sustainable development in Algeria and the challenges that await it. International Islamic Economics Journal. (31): 23 p.
- [36] R.N.V.A., 2019. "Progress in the implementation of the SDGs, Responsibility, culture of peace, diversity and plurality in the service of the 2030 Agenda".23441MAE_rapport_2019_complet.pdf (un.org)
- [37] CDER., 2015. The controversial relationship between energy and sustainable development.https://www.cder.dz/spip.php?article1452 consulted on: April 2, 2023.
- [38] Kamel Ait Cherif., 2021. https://www.reporters.dz/kamel-ait-cherif-expert-latransition-energetique-se-pose-comme-une-necessite-absolue/, consulted on: April 2, 2023.
- [39] Hadjam., 2020. Renewable energies and Algeria: The big bluff. https://algeriawatch.org/?p=73125, accessed: April 2, 2023.
- [40] Bounab and Kanté., 2020. Diagnosis of the Ben-Djerrah network using EpanetArcgis coupling with consideration of the problem of leaks. Master memory. University of Guelma May 8, 1945: 16p.

- [41] Nichane M and Khelil M.A., 2015. Climate change and water resources in Algeria: vulnerability, impact and adaptation strategy. Larhyss Journal, (21): 15-23p
- [42] Hamiti and Bouzadi., 2021. Towards a green economy for sustainable development in Algeria. Organization & Work Review. 10(4), 192-211p